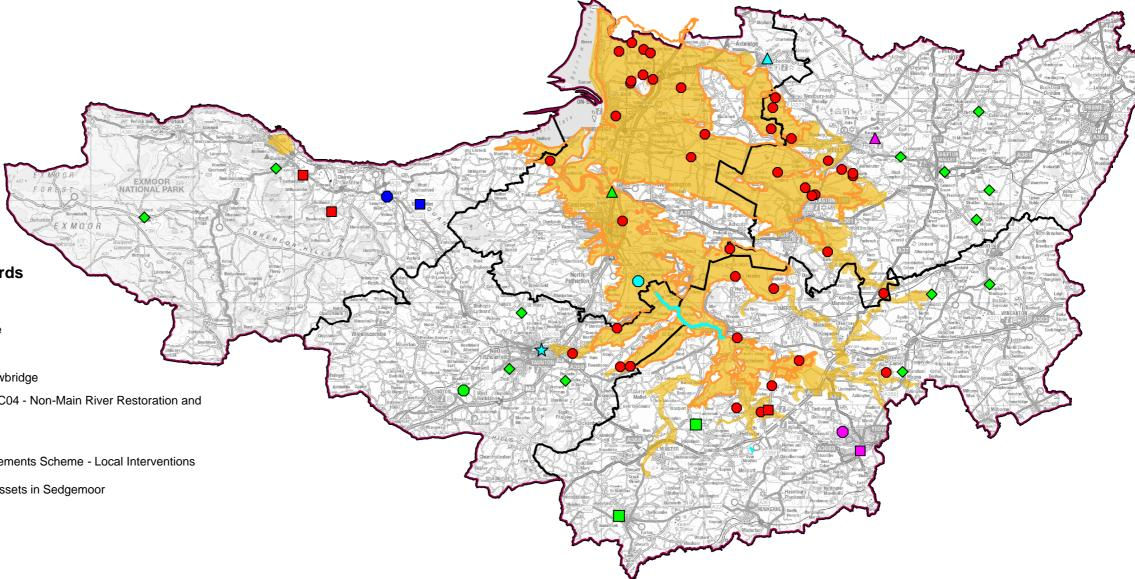


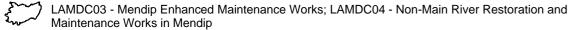
SRA 2019-2020 Enhanced Programme of Works



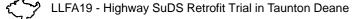
KEY

SRA Works 2019-2020 funded by Council Tax & Internal Drainage Boards

- FWLM02 Yeovil Urban SuDS Study
- FWRS04-20 Preston Brook, Yeovil Enhancement Scheme
- IDB09-20 Remedial works to culverts under the highway
 - IDB13-20 Pioneer Dredging River Parrett Oath to Burrowbridge



- ▲ LAMDC05 Knapp Hill Catchment Feasibility Study
- ★ LATDBC01-20 Taunton Strategic Flood Alleviation Improvements Scheme Local Interventions
- LASDC02-20 Enhanced Maintenance of Land Drainage Assets in Sedgemoor
- ♦ LAWSC04 Sampford Brett Maintenance Works
- LAWSC05 Woolston Moor Flood Alleviation Scheme
- LAWSC06 West Somerset Streams Maintenance
- LHA01-20 Countywide de-silting of Structures
- LHA117 A38 Blackbird Bends Flood Alleviation Study
- LHA118 and LHA119 Silt-trap Installations
- ▲ LHA121 Wetland Biomass Feasibility Study
- ▲ LLFA17 Cheddar Study



LLFA21 - Moorland Surface Water and Drainage Improvements



Works within Somerset Level & Moors Area - WS5 COAD1 - Co-Adapt EU Project Somerset

WS5 PILOT - Community Flood Information Pilot Project

~

Across Somerset: FWLM01-20 - Land Management & Natural Flood Management to Slow the Flow (soil management, cropping changes, highway flooding hotspots); LHA03-20 - Enhanced Gully Emptying; LHA04-20 - Enhanced Drain Jetting; LHA05-20 - 'Targeted' Road Edge Cleaning; LLFA01-20 CCTV Surveys of privately owned drains



© Crown Copyright and database right (2017). Ordnance Survey 100038382



Scale: 1:369,700